# Late Holocene vegetation dynamics and monsoonal climatic changes in Jammu, India

## MOHAMMAD FIROZE QUAMAR

Birbal Sahni Institute of Palaeosciences, Lucknow – 226007, India; e-mail: quamar\_bot@yahoo.co.in, mohdfiroze\_quamar@bsip.res.in

Received 25 October 2021; accepted for publication 28 June 2022

ABSTRACT. Knowledge of the Holocene Indian Summer Monsoon (ISM) variability is important for understanding the spatio-temporal dynamics of the ISM precipitation. In this study, a Late Holocene pollen proxy record of the changes in the ISM intensity from a 1.8 m deep lacustrine sedimentary deposit in Jammu District (Jammu and Kashmir State) in India is presented. The results show that between ~3205 and 2485 cal yr BP, mixed broad-leaved/conifer forests occurred in the region under a warm and humid climate, probably indicating high monsoon precipitation. Subsequently, the conifers, such as *Pinus* sp., *Cedrus* sp., *Abies* sp., *Picea* sp. and *Larix* sp. increased comparatively and show dominance over the existing broad-leaved taxa between ~2485 and 1585 cal yr BP under a cool and dry climate with reduced monsoon precipitation. The climate further deteriorated (towards attaining aridity under reduced monsoon condition) during ~1585 to 865 cal yr BP, which coincides with the Dark Ages Cold Period (DACP: CE/AD 400–765; 1185–1550 cal yr BP). Since ~865 cal yr BP (CE/AD 1085 onwards) to Present, the broad-leaved taxa, such as *Alnus* sp., *Betula* sp., *Ulmus* sp., *Carpinus* sp., *Corylus* sp. and *Quercus* sp. started expanding and showed their dominance over the conifers, indicating a warm and humid climate in the region with increased monsoon precipitation. This phase partly corresponds with the Medieval Climatic Anomaly (MCA) between CE/AD 950 and 1300. Thus, the ISM rainfall intensity is linked with some of the global climatic trends in the present study.

KEYWORDS: vegetation, climate, Southwest Summer Monsoon (SWSM), Late Holocene, Jammu and Kashmir, India

# INTRODUCTION

The Indian Summer Monsoon (ISM) is one of the most important climate systems in the world (Wang, 2006). It is caused by the difference between annual temperature trends over land and sea (Halley, 1686; Dash, 2007). Moreover, it is, in fact, the seasonal reversals in wind direction, which results in a strong rainfall during the summer (McGregor and Nieuwolt, 1998; Colin et al., 1998). It plays a pivotal role in the global hydrological cycle (Bhushan et al., 2018) and is the contributor of ~80% of the total rainfall to south Asian countries (Gadgill, 2003), which influences the agricultural productivity and socio-economic well-being of about two-thirds of the world's population (Benn and Owen, 1998). As the ISM is key to the Indian climate, an understanding of its variability is imperative for understanding the present climate and also for the prediction of future climates (Singhvi et al., 2010; Cai et al., 2010).

Jammu and Kashmir, located between 73°25′E and 80°30′E, and 32°17′N and 37°20′N in the extreme north of the country, constitutes about 9.2% of the recorded forests of the state's total geographic area, as well as 2.6% recorded forest of the country's geographic area. The state houses many wetlands, comprising lakes and swamps as archives for understanding the vegetation and climate change during the

This is an Open Access article, distributed under the terms of the Creative Commons Attribution license (http://creativecommons.org/licenses/by/4.0/), which permits unrestricted re-use, distribution, and reproduction in any medium, provided the original work is properly cited.

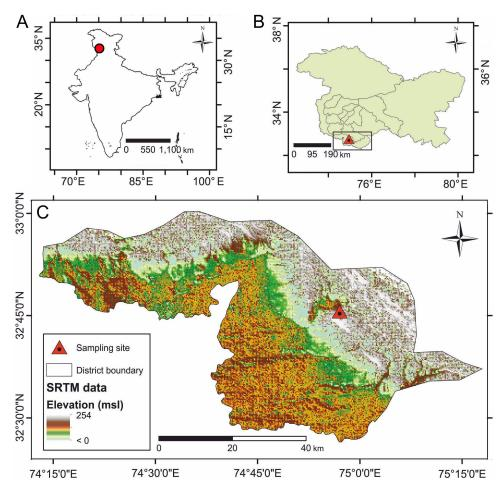
<sup>© 2022</sup> W. Szafer Institute of Botany, Polish Academy of Sciences

geological time frame. Moreover, lacustrine sediments, besides other records, preserve the signatures of monsoonal climate through preserving the pollen and spores, which are produced by the vegetation (Faegri and Iversen, 1964; Gaussen et al., 1965; Sun and Wu, 1987; Gasse et al., 1991; Gunnell, 1997; Bonnefille et al., 1999; Kar et al., 2002; Chen et al., 2006; Singhvi et al., 2010; Rawat et al., 2015; Quamar et al., 2017, 2021; Kar and Quamar, 2019, 2020; Quamar, 2019, 2021, 2022; Quamar and Kar, 2020; Quamar and Bera, 2020, 2021 and references cited therein). The present study, thus, has been carried out with a key objective of providing vegetation and ISM-influenced climate change during the Late Holocene (~3200 cal yr BP) from the Jammu District of Jammu and Kashmir, India. The present site was chosen as it receives most of the precipitation (~85–90%) due to the ISM. Agricultural practices and their subsequent pace, as well as human impact during different phases, which

was also possibly influenced by the ISM variations, have been suggested in the present communication.

# STUDY AREA, VEGETATION AND CLIMATE

Bajalta lake is located about 18 km northwest of Jammu city (32°45.621'N, 74°57.026'E; 390 m a.s.l.) in the Lesser Himalaya, India (Fig. 1). Jammu region is represented by a mosaic of mountain ranges (Siwalik Hills in the south and Lesser Himalayan Mountains northwards up to Pir Panjal Range) along with river terraces, valleys and gorges (Mir, 2003). Silt deposits dominate in Jammu foothills (Chakrapani, 2005), whereas fine silt deposits of Jammu correspond to increase in the average basin-erosion rates during the late Pleistocene and Holocene (Ganjoo and Kumar, 2012). Alluvial soils, as well as stony and sandy soils



**Figure 1**. **A**. Geographic map of India, the Jammu area is marked by a circle; **B**. Geographic map of Jammu and Kashmir States, Jammu area indicated; **C**. Shuttle Radar Topographic Mission (SRTM) digital elevation map (DEM) of Jammu (Jammu and Kashmir), India, showing the study area at Jammu. Figure is created using ArcGIS 10.3.

lame of taxa	Name of families	Name of taxa	Name of families		
Trees:		Herbs:			
'inus roxburghii Sarg.	Pinaceae	Acalypha Hassk.	Euphorbiaceae		
edrus libani A.Rich.	Pinaceae	Ajuga bracteosa Wall. ex. Benth	Lamiaceae		
<i>Quercus dilatata</i> Tenore	Fagaceae	Andrpsace rotundifolia Hook. f.	Primulaceae		
9. ilex L.	Fagaceae	Apluda mutica L.	Poaceae		
fallotus philippinensis (Lam.) Muell. Arg.	Euphorbiaceae	Arisaema wallichianum Hook.f.	Araceae		
cacia catechu (L. f.) P.J.H. Hurter & Mabb.	Fabaceae	Brassica sp. L.	Brassicaceae		
. <i>modesta</i> Wall.	Fabaceae	Artemisia L.	Asteraceae		
yzygium cumini (L.) Skeels.	Myrtaceae	Bupleurum falcatum L.	Apiaceae		
lacourtia indica (Burm. f.) Merr.	Salicaceae	B. setaceum Fenzl	Apiaceae		
<i>Putea monosperma</i> Taub.	Fabaceae	Calamintha clinopodium Mill.	Lamiaceae		
annea coromandelica (Houtt.) Merr.	Anacardiaceae	Malva rotundifolia L.	Malvaceae		
langifera indica L.	Anacardiaceae	Pilea umbrosa Wall. ex Benth	Urticaceae		
'icus benghalensis L.	Moraceae	Themeda anathera Hack.	Poaceae		
Dalbergia sissoo Roxb.	Fabaceae	Cymbogon martini Wats.	Poaceae		
Cubus fruticosus G.N. Jones	Rosaceae	Paspalum commersoni Lamk.	Poaceae		
laeodendrum roxburghii W. & A.	Celasteraceae	Thysanolaena maxima Kuntze	Poaceae		
Phododendron arboretum Sm.	Ericaceae	Polygonum L.	Polygonaceae		
rinsepia utilis Royle	Rosaceae	Members of Poaceae	Poaceae		
Voodlandia heynei Sant & Merch	Rubiaceae	Members of Brassicaceae	Brassicaceae		
Shrubs:		Members of Amaranthaceae	Amaranthaceae		
odonea viscosa Jacq.	Sapindaceae	Members of Boraginaceae	Boraginaceae		
<i>lyctanthes arbour-tristis</i> Linn.	Oleaceae	Members of Ranunculaceae	Ranunculaceae		
dhatoda vasica (L.) Nees	Acanthaceae	Members of Rosaceae	Rosaceae		
Voodfordia fruticosa (L.) Kurtz	Lythraceae	Members of Cyperaceae	Cyperaceae		
izyphus jujuba Mill.	Rhamnaceae	Climbers:			
ndigofera heterantha Wall.	Fabaceae	Phaera vahlii Benth.	Fabaceae		
olebrookea oppositifolia Sm.	Lamiaceae	Hiptage benghalensis Kurz.	Malpighiaceae		
Verium sp. L.	Apocynaceae	Shuteria densifolia Benth.	Fabaceae		
<i>Paphne cannabina</i> Wall. ex W.W.Sm. & Cave	Thymelaeceae	Clematis brandis L.	Ranunculaceae		
dhatoda vasica Nees	Acanthaceae	Pueraria tuberose D.C.	Fabaceae		
rgyrolobium flaccidum (Royle) Jaub. & Spach		Argyeria thomsonii Craib ex. Bahu	Convolvulaceae		
erberis sp. L.	Berberidaceae	Dregea volubilis Benth.	Apocynaceae		
<i>Daphne</i> sp. L.	Thymelaeaceae				
<i>limosa rubicaulis</i> Lamk	Fabaceae	deciduous forest elements. However, sub tropical pine forests, lower Siwalik Chirpin ( <i>Pinus roxburghii</i> ), Pine forests, sub- tropical dry evergreen forests, Himalayan mois			
ymnosporia royleana Wall. ex M.A. Laws	Celastraceae				
Iyrsine Africana L.	Primulaceae				
unica granatum L.	Lythraceae				
anthoxylum alatum Mill.	Rutaceae				
iziphus vulgaris Lam.	Rhamnaceae	temperate forests, Himalay	temperate forests, Himalayan dry temper		
<i>ittosporum nepalense</i> Rheder & Wils	Pittosporaceae	ate forests, alpine and moist-alpine forest are the main forest types representing th vegetation of the study area. Moreover, dr			
ndigofera cassioides Rott. ex. DC.	Fabaceae				
olebrookia oppositifolia Sm.	Lamiaceae				
Verium indicum Mill.	Apocynaceae				
Peinwardtia indica Dumont.	Linaceae	mixed deciduous types of vegetation ar			
mblica tsjarian Cottam. DC.	Phyllanthaceae	found around Jammu plains (Sharma and Kachrea 1981; Singh et al. 2002; Mir 2002			

Phyllanthaceae

Acanthaceae

Fabaceae

Table 1. Forest communities, which are common around the sampling site of the study area

are the main soil types in the study area (Mir, 2003), which support the cultivation of crops around the study area.

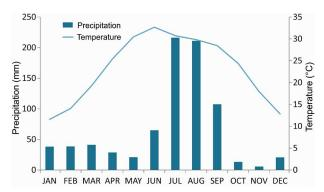
Antidesma diandrum Roth

Eranthemum pluchellum Andr.

Caessalpinia decapetata Alston.

The present day vegetation around the sampling site is constituted of *Pinus* spp., *Cedrus* spp. and *Quercus* spp., as well as sub-tropical mixed deciduous types of vegetation are found around Jammu plains (Sharma and Kachroo, 1981; Singh et al., 2002; Mir, 2003; Quamar, 2019). The common forest communities are shown in Table 1. Monsoon-influenced humid subtropical climate (Cwa) is found around the study area (Köppen, 1918). Mean monthly precipitation and temperature around Bajalta Lake,

tion and temperature around Bajalta Lake, Jammu District were taken from the nearest Climatic Research Unit Time Series (CRU TS) dataset version 4.01 with  $0.5 \times 0.5$  gridded



**Figure 2**. Nearest Climate Research Unit Time Series (CRU TS) version 4.01,  $0.5 \times 0.5$  gridded climate data points (1901–2016) showing mean monthly precipitation and temperature around Bajalta Lake, Jammu District

climate data points (1901–2016) are shown in Fig. 2 (Harris et al., 2014). The foot hills and the Siwalik region of Jammu receive the rains caused by southwest monsoon (ISM). During the winter months of December, January, and February, however, the area receives some winter precipitation due to the Western Disturbances.

# MATERIAL AND METHODS

A 1.8 m deep trench was dug in a dried part of the lake bed of Bajalta Lake (BL) (Fig. 3), although, there are significant differences in water level in different parts of the lake. Eigteen samples were taken from the trench at 10 cm intervals for pollen analysis. Seven bulk samples were also taken at larger intervals for conventional radiocarbon dating.

Two lithozones are evident in the profile. The topmost lithozone (down to 100 cm) is composed of blackish clayey soil followed by brownish clayey soil to the bottom of the profile.

Extraction of pollen and spores from sediment samples followed the procedure of Erdtman (1943). Counting of palynomorphs was carried out using a transmitted light microscope (Olympus BX50). Authored reference material (Gupta and Sharma, 1987; Nair, 1965; Nayar, 1990; Quamar and Srivastava, 2013) and the reference collections at the Birbal Sahni Institute of Palaeosciences (BSIP) Herbarium, Lucknow, India were of great help in the identification of palynomorphs. More than 300 terrestrial pollen grains were counted per sample. Pollen percentages were calculated using the Total Pollen Sum (TPS) of terrestrial plants pollen only. Pollen of aquatic plants, marshy taxa as well as spores of algae, ferns and fungi were excluded from the TPS, however, their percentages were calculated using the TPS. The pollen diagrams (Figs 4 and 5) were constructed using TILIA software (Grimm, 1991). Taxa were grouped according to their life form and ecology (CONISS; Grimm, 1987), arranged in the pollen diagrams as trees, shrubs, herbs, marshy taxa, aquatics, algal remains, ferns and fungal spores.

One sample, out of the seven bulk samples, rich in carbon content was radiocarbon (<sup>14</sup>C) dated (1630  $\pm$  80 cal yr BP at 85–100 cm depth; Lab code: BS 4036) at the Birbal Sahni Institute of Palaeosciences (BSIP), Lucknow using conventional radiocarbon dating technique. Based on this single date (and considering the surface as modern), the sedimentation rate has been calibrated to 18yr/cm for this profile. Assuming this sedimentation rate to be constant for the entire sediment profile, four more estimates, such as 3205 cal yr BP at 180 cm depth, 2485 cal yr BP at 140 cm depth, 1585 cal yr BP at 90 cm depth and 865 cal yr BP at




Figure 3. Trench profile (A), lithology (B), as well as palynological and radiocarbon (14C) dating of samples

Arboreal taxa (	trees and shrubs)	Non-arboreal taxa (herbaceous taxa)	Ferns and other pteridophytic spores	Algal and fungal spores
Subtropical forest elements (Regional tree taxa) Conifers: <i>Pinus</i> sp.	Temperate forest and alpine elements (Extra-regional tree and shrubby taxa) Conifers: <i>Cedrus</i> sp., <i>Abies</i> sp.,	Terrestrial herbs: Poaceae (Grasses) Cultural pollen taxa: Cerealia, Cheno/Am (Amaran- thaceae), Caryophyllaceae, Artemisia sp., Alternanthera sp.,	Monolete fern spores, trilete fern spores, lycopods, <i>Ceratopteris</i> sp.	Algal spores: Zygospores of Zygnema sp., Pseudoschizaea sp. Fungal spores: Glomus sp., Diplo-
Broad-leaved taxa: Ulmus sp., Juglans sp., Quercus sp., Mallotus sp., Fraxi- nus sp., Bombax sp., Syzygium sp.	<ul> <li>Picea sp., Larix sp.</li> <li>Broad-leaved taxa: Alnus sp., Betula sp., Carpinus sp., Corylus sp., Ilex sp., Salix sp., Aesculus sp., Celtis sp., Skimmia sp., Rhododendron sp.</li> <li>Alpine scrub: Ephedra sp.</li> <li>Tropical, sub-tropical and warm temperate: Dodonea sp.</li> </ul>	Brassicaceae, Urticaceae Heathland taxa: Tubuliflorae (Asteraceae), Aconitum on (Panungulaceae)		dia sp., Curvularia sp., Nigrospora sp., Helminthosporium sp., Tertraploa sp., Cookeina sp., Alter- naria sp., etc.

Table 2. Pollen (and spore) from sub-tropical, temperate and alpine areas, recovered for the present study

50 cm depth have been extrapolated to differentiate the vegetation dynamics and contemporary climatic events in the region.

#### RESULTS

Four pollen zones (BL-I, BL-II, BL-III and BL-IV) were identified in the pollen diagram, based on the varying frequencies of the prominent arboreal and non-arboreal taxa. These pollen zones were defined on the basis of the recovered plant pollen taxa, especially arboreal ones from sub-tropical, temperate and alpine areas (Table 2) and are designated with the initials 'BL' after the name of the site of investigation, Bajalta Lake. The pollen zones numbered from bottom to top are described below:

## **Pollen Zone Bl-I**

# (180–140 cm; ~3205 to 2485 cal yr BP)

This pollen zone covering a time bracket of  $\sim$ 3205 to 2485 cal yr BP is characterized by the presence of higher frequencies of arboreals, especially broad-leaved tree taxa, constituting the mixed broad-leaved/conifer forest (Fig. 4). *Pinus* sp. (pollen average  $\sim$ 16%), among the conifers (needle-leaved taxa) of arboreal elements, has been recorded in representative frequencies. *Cedrus* sp. (pollen average 7.5%) follows

the dominating coniferous taxon. However, the pollen of Abies sp. (average  $\sim 3\%$ ), Picea sp. (average 1%) and *Larix* sp. (average  $\sim$ 1%) have been recorded in low frequencies. Among the broad-leaved taxa, the pollen of Alnus sp. (average ~17%), Betula sp. (average 15%), Carpinus sp. (average 12%), Corvlus sp. (average ~10%), Ulmus sp. (average  $\sim 7\%$ ) and Quercus sp. (average  $\sim 6\%$ ) have been encountered in high frequencies. Juglans sp. (pollen average 1%), Salix sp. (pollen average  $\sim 1\%$ ) and Mallotus sp. (pollen average  $\sim 2\%$ ) have low values. *Bombax* sp. and Syzygium sp., the dry mixed deciduous elements of the forest growing in vicinity of the study area have also been recorded with ~1-1.2% pollen on average (Fig. 4). Among the shrubby taxa, the pollen of *Ephedra* sp. (average ~1.5%), Dodonea sp. and Rhododendron sp. (both average  $\sim 1\%$ ) have been recorded in low frequencies. Poaceae, among the non-arboreals (herbaceous elements) represents an average of ~35% of the total pollen sum. Cerealia (pollen average  $\sim 4.5\%$ ) and the other cultural pollen taxa, such as Cheno/Am (Amaranthaceae), Caryophyllaceae, Artemisia, Brassicaceae, Alternanthera and Urticaceae contribute with an average value of 19.38% in the total pollen sum. Tubuliflorae (Asteraceae, pollen average  $\sim$ 9%) is followed by other terrestrial herbs, such as Aconitum sp., Oldenlandia sp., Malvaceae,




Figure 4. Pollen diagram of needle-leaved taxa (conifers) and broad-leaved tree taxa from Bajalta Lake, Jammu District

Liguliflorae, Potentilla sp. (Rosaceae), Xanthium, Justicia and Boraginaceae with an average contribution of 20.23% in the total pollen sum. Cyperaceae, Polygonum plebeium, Polygonum serrulatum, Pimpinellla sp. and Polygala sp. are the marshy taxa, which have been recorded in low values (pollen average  $\sim 2\%$ ). Lemna, Typha and Potamogeton, the aquatic taxa, have been recorded in moderate values (average ~4%), whereas Zygnema (zygospores) and Pseudoschizaea sp. are the algal spores and are represented in low values (average  $\sim 1\%$ ). Trilete and monolete fern spores, as well as lycopods appear in low values (<1%). Monolete and trilete fern spores, as well as other pteridophytic spores, such as lycopods and *Ceratopteris* sp. have been recorded with moderate values (average  $\sim 6\%$ ) (Fig. 5). The fungal spores, such as Glomus sp., Diplodia sp., Curvularia sp., Helminthosporium sp., Nigrospora sp., Tetraploa sp., Cookeina sp., Alternaria sp. and bicelled fungal spores have been recorded in moderate to low values (average  $\sim 11\%$ ) in this pollen zone (Fig. 5).

## **Pollen Zone Bl-II**

#### (140–90 cm; ~2485 to 1585 cal yr BP)

This pollen zone encompassing a time span between ~2485 and 1585 cal yr BP is also characterized by the presence of higher frequencies of arboreals, especially conifers, over the nonarboreal taxa, constituting the mixed conifer/ broad-leaved forest (Fig. 4). *Pinus* sp. (pollen average ~32%) has been recorded in very high frequencies. *Cedrus* sp. (pollen average ~22%)

followed *Pinus* sp. The pollen of other conifers, such as Abies sp. (average  $\sim 9.2\%$ ), has also high values, however, *Picea* sp. (pollen average 3.2%) and *Larix* sp. (average ~3%) have been recorded in moderate frequencies. Among the broad-leaved taxa, which have decreased values compared to the previous pollen zone, the pollen of Alnus sp. (average ~8%), Betula sp. (average 7.3%), Carpinus sp. (average ~5%), Corylus sp. (average ~2%), Ulmus sp. (average  $\sim 3.3\%$ ) and Quercus sp. (average  $\sim 3\%$ ) have been encountered in moderately high frequencies. Juglans sp. (pollen average ~1%), Salix sp. (pollen average  $\sim 1\%$ ) and *Mallotus* sp. (pollen average  $\sim 1.5\%$ ) have low values. Bombax sp. and Syzygium sp., the dry mixed deciduous elements of the forest growing in vicinity of the study area have also been recorded in average pollen values of  $\sim 1\%$  only (Fig. 4). Ephedra sp. (average ~1%) has been encountered in low values, however, Dodonea sp. (average  $\sim 5\%$ ) has been recorded in comparative high frequencies. Poaceae has high values with a pollen average of ~43%, whereas Cerealia and other cultural pollen taxa have contributed with an average value of 22% in the total pollen sum. Tubuliflorae and other heathland taxa have contributed with a pollen average of 16.33% in the total pollen sum. Marshy and aquatic taxa decreased comparatively and have been recorded in low values (pollen average ~1–2%). Algal spores also decreased and have been represented in low values (spores average  $\sim 1\%$ ). Trilete and monolete fern spores have appeared in low values comparatively (spores

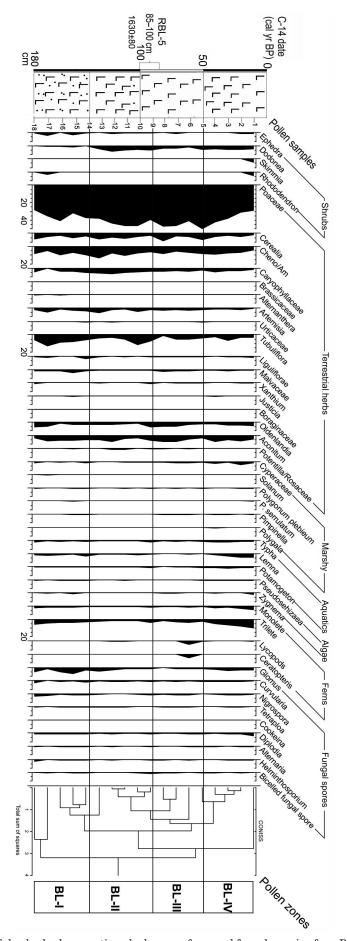


Figure 5. Pollen diagram of shrubs, herbs, aquatics, algal spores, ferns and fungal remains from Bajalta Lake, Jammu District

average 3%) (Fig. 5). The fungal spores, such as *Glomus* sp., *Diplodia* sp., *Curvularia* sp., *Helminthosporium* sp., *Nigrospora* sp., *Tetraploa* sp., *Cookeina* sp., *Alternaria* sp. and bicelled fungal spores also decreased compared to the previous pollen zone and have been recorded in low values (average  $\sim7\%$ ) (Fig. 5).

#### **Pollen Zone Bl-III**

#### (90–50 cm; ~1585 to 865 cal yr BP)

This pollen zone with a solitary radiocarbon date of 1630±80 cal yr BP (85–100 cm depth) and encompassing a time interval between ~1585 and 865 cal yr BP again shows the presence of mixed conifer/broad-leaved forest in the region (Fig. 4). The recovered pollen assemblages have shown the much higher frequencies of conifers among the arboreals and low values of non-arboreals. The values of Pinus sp. (pollen average  $\sim 35\%$ ) increased comparatively so as the values of *Cedrus* sp. (pollen average  $\sim 22\%$ ) and Abies sp. (average  $\sim 12\%$ ) in this pollen zone. *Picea* sp. (pollen average  $\sim 4\%$ ) and *Larix* sp. (average  $\sim 3\%$ ), however, have been recorded in moderate frequencies. The pollen of Alnus sp. (average ~4%), Betula sp. (average 4%), Carpinus sp. (average ~3.3%), Corylus sp. (average 1%), Ulmus sp. (average  $\sim 3.5\%$ ) and Quercus sp. (average  $\sim 1.5\%$ ), among the broad-leaved taxa, have been encountered in low frequencies compared to the previous pollen zone. Juglans sp., Salix sp., Mallotus sp. (all with pollen average  $\sim 1\%$ ), as well as *Ilex* sp., *Celtis* sp. and *Fraxinus* sp. (pollen average  $\sim 0.5\%$ ) have very low values, and appeared in this pollen zone for the first time. Bombax sp. and Syzygium sp. have also been recorded with a pollen average of ~0.5% only (Fig. 4). Ephedra sp. (average ~0.5%) has been encountered in very low values compared to the previous pollen zones, also Dodonea sp. (average 3%) has been recorded in low frequencies compared to the previous pollen zone. Poaceae has a pollen average of ~43% and has been recorded in very high values compared to the previous pollen zones, whereas Cerealia and other cultural pollen taxa decreased a bit and has contributed with an average value of 19.2% to the total pollen sum. Tubuliflorae and other heathland taxa also decreased comparatively and has contributed with an average of ~16% to the total pollen sum. Marshy taxa increased a bit and has been recorded with an average of  $\sim 2\%$ , whereas aquatic taxa have been recorded with an average of  $\sim 2\%$ 

with a bit decreased value. Algal spores have been represented in low values (spores average ~0.5%) and decreased comparatively. Trilete and monolete fern spores, as well as lycopods and *Ceratopteris* sp. are recorded in high values as in Pollen Zone I (Fig. 5). The fungal spores, such as *Glomus* sp., *Diplodia* sp., *Curvularia* sp., *Helminthosporium* sp., *Nigrospora* sp., *Tetraploa* sp., *Cookeina* sp., *Alternaria* sp. and bicelled fungal spores also decreased compared to the previous pollen zones and have been recorded in low values comparatively (average ~6%) (Fig. 5).

## **Pollen Zone Bl-IV**

#### (50–0 cm; ~865 cal yr BP to present)

This topmost pollen zone with a temporal range of ~865 cal yr BP to Present has shown the presence of mixed broad-leaved/conifer forest in the region (Fig. 4). A conspicuous reduction in *Pinus* sp. (pollen average  $\sim 15.5\%$ ) has been recorded in this pollen zone compared to the previous pollen zones. However, Cedrus sp. (pollen average ~8.5%), Abies sp. (average  $\sim 3.1\%$ ), Picea sp. (average  $\sim 1.1\%$ ) and Larix sp. (average  $\sim 1\%$ ) have been recorded in moderate to low frequencies with decreased values compared to the previous two pollen zones. Simultaneously, broad-leaved taxa, such as Alnus sp. (average 16%), Betula sp. (average ~17%), Carpinus sp. (average 10.3%), Corylus sp. (average ~5.5%), Ulmus sp. (average 9%) and Quercus sp. (average 4.5%) have been encountered in very high frequencies compared to the previous two pollen zones and almost reached similar frequencies as in Pollen Zone I. Mallotus sp. (pollen average 3.1%), Juglans sp. (pollen average 2%), Salix sp. and Aesculus sp. (appeared for the first time in this pollen zone) (pollen average 1% each) have low values, but compared to the previous pollen zones, their values are higher. Bombax sp. and Syzygium sp. have also been recorded with a pollen average of 1% only and remained almost the same as in the previous pollen zones (Fig. 4). Ephedra sp., Rhododendron sp. and Skimmia sp. (average ~1% each) have been encountered in low values, however, Dodonea sp. (average 4%) has been recorded moderately. Poaceae has a pollen average of  $\sim$ 35% and decreased compared to the previous two pollen zones. Cerealia and other cultural pollen taxa also decreased comparatively and have contributed with an average pollen value

of 14.2% to the total pollen sum. Tubuliflorae and other heathland taxa also decreased comparatively and have contributed with a pollen average of ~15% to the total pollen sum. Marshy and aquatic taxa increased comparatively and have been recorded with pollen averages of 3.2% and 6%, respectively. Algal spores have been represented in low values (spores average 1.1%) and have increased values comparatively. Trilete and monolete fern spores, as well as lycopods and *Ceratopteris* sp. have been recorded in high values in this pollen zone (average  $\sim 10.5\%$ ) (Fig. 5). The fungal spores, such as *Glomus* sp., *Diplodia* sp., *Cur*vularia sp., Helminthosporium sp., Nigrospora sp., Tetraploa sp., Cookeina sp., Alternaria sp. and bicelled fungal spores increased compared to the preceding two pollen zones and have been recorded in high values comparatively (average ~8.5%) (Fig. 5).

# DISCUSSION

The palynological sequence has demonstrated that between ~3205 and 2485 cal yr BP (Pollen Zone BL-I), mixed broad-leaved/conifer forests occurred in the region as evidenced by the good representation of broad-leaved taxa, such as Alnus sp., Betula sp., Carpinus sp., Corylus sp., Ulmus sp., Quercus sp., as well as conifers, such as *Pinus* sp. and *Cedrus* sp. In addition, other broad-leaved taxa, such as Juglans sp., Mallotus sp., Salix sp., Bombax sp. and Syzygium sp., coupled with Ephedra sp., Dodonea sp. and Rhododendron sp., the shrubby taxa, were also recorded scarcely (Figs 4 and 5; Table 2). The plant pollen assemblage suggests that the region enjoyed a warm and humid climate indicative of increased monsoon precipitation. This phase is partially correlated with the fourth phase of the Mansar Lake (ML-IV, ~3000-750 cal yr BP), Jammu District wherein similar palaeovegetation and palaeoclimate were reconstructed (Trivedi and Chuahan, 2008); with the first phase of Chharaka Tal (Sat Tal, ~2800-1900 yr BP), Garhwal Himalaya (Chauhan et al., 1997), India. Also, increased monsoon has been inferred from Dokriani Glacier (DG 3, ~3500-1000 yr BP), Garhwal Himalaya (Phadtare, 2000) and matches partly with the inference drawn in the present study (Figs 6 and 7). The herbaceous vegetation was mainly composed of grasses (Poaceae), and Tubuliflorae. However, the record of Cerealia and other cultural pollen taxa, such as Cheno/Am (Amaranthaceae), Caryophyllaceae, Artemisia sp., Alternanthera sp., Urticaceae indicate that the area around the lake was under some sort of agricultural practice and other human activity. The presence of aquatic taxa, such as Typha, Lemna and Potamogeton in moderate values, as well as freshwater algae, Zygnema (zygospores) and Pseudoschizaea sp., and sedges (Cyperaceae), Polygonum plebeium, P. serrulatum, Pimpinella sp., and Polygala sp., though meagrely, is suggestive of the existence of a lake with marshy margins during this phase.

Subsequently between ~2485 and 1585 cal yr BP (Pollen Zone BL-II), with the comparative increased and dominating values of conifers, such as Pinus sp., Cedrus sp., Abies sp., Picea sp. and Larix sp. and concurrent reduction of the broad-leaved taxa, such as Alnus sp., Betula sp., Carpinus sp., Corylus sp., Ulmus sp. and Quercus sp. (Figs 4 and 5; Table 2) compared to the previous phase, the mixed conifer/broad-leaved forests succeeded the mixed broad-leaved/conifer forests in the region under a cool and dry climate with reduced monsoon precipitation. This phase partly matches with the second sub-phase of the Dewar Tal area (DT-IIb, ~2000–1400 yr BP), Lesser Garhwal Himalaya (Chauhan and Sharma, 2000) and with the second phase of Chharaka Tal (Sat Tal, ~1900–1200 yr BP), Garhwal Himalaya (Chauhan et al., 1997), India. Chauhan et al. (2000), on the basis of pollen analysis of Sitikher bog near Kunzum Pass, Himachal Pradesh, indicated a cold and dry climate in the upper Spiti region between 2300 and 1500 yr BP (Figs 6 and 7). Grasses and Tubuliflorae constitute the herbaceous vegetation during the time slice too. Human activity increased comparatively.

Between ~1585 and 865 cal yr BP (Pollen Zone BL-III), the climate further deteriorated (towards aridity) as can be seen with the marked enhancement of the existing conifers and a simultaneous extreme reduction in the broad-leaved elements (Figs 4 and 5; Table 2), attributed to further reduction in monsoon precipitation. The mixed conifer/broad-leaved forests continued to flourish in the region under cool and dry climate with reduced monsoon precipitation in this phase, which can be correlated with the Dark Ages Cold Period (DACP: CE 400-765: 1185 and 1550 cal yr BP: Helama et al., 2017; Singh et al., 2020; Naidu et al., 2020) (Figs 6 and 7). Moreover, this phase partially matches the second phase of the Naini-Tal (SRT.C-II, ~1200–124 cal yr BP), NainiTal District (Gupta, 2002), Kumaun Himalaya; with the second phase of a lacustrine sediment profile from Darjeeling (Jore-Pokhari) (JP II, ~1600–1000 yr BP), Eastern Himalaya (Chauhan and Sharma, 1996); with the third phase of Chharaka Tal (Sat Tal, ~1200 yr BP to Present), Garhwal Himalaya (Chauhan et al., 1997); with the second phase of Kupup Lake (KPII, ~1800– 1450 yr BP), Sikkim Himalaya, (Sharma and Chauhan, 2001), India (Figs 6 and 7). Human activity and the pace of cereal-based agricultural activity decreased comparatively during this time period, as Cerealia and other cultural pollen taxa show a declining trend.

Since ~865 cal yr BP(AD 1085 onwards) to Present (Pollen Zone BL-IV), the mixed broad-leaved/conifer forests came into existence with the improvement and dominance of *Alnus* sp., *Betula* sp., *Ulmus* sp., *Carpinus* sp., *Corylus* sp. and *Quercus* sp. over the existing conifers, such as *Pinus* sp., *Cedrus* sp., *Abies* sp., *Picea* sp. and *Larix* sp. and replaced the mixed conifer/broad-leaved forest (Figs 4 and 5; Table 2) in the region under a warm and humid climate with increased monsoon precipitation. The findings of this phase coincide with the inferences drawn from the Surinsar Lake (SL-VI, ~800 cal yr BP to Present), Jammu District (Trivedi and Chauhan, 2009),


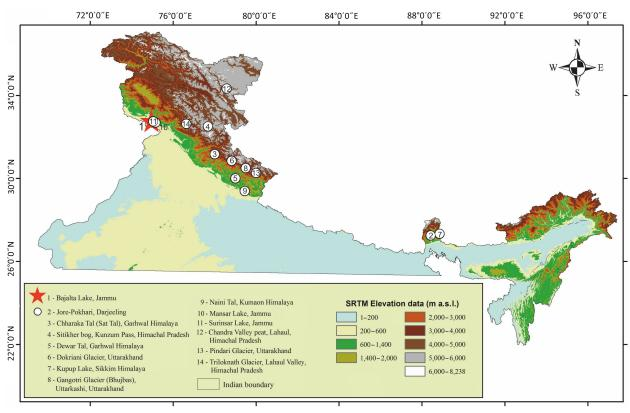


Figure 6. The diagram showing the palaeoclimatic inferences of the present study, as well as their correlation with the other studies from the Indian sub-continent



**Figure 7**. Shuttle radar topographic mission (SRTM) digital elevation map (DEM) of India showing the regional correlation in relation to the present lake of the Jammu District (1). The rest of the correlated studies (2–14) are given as legend. (For interpretation of the references to colour in this figure legend, the reader is advised to see the web version of this article). Source: Fig. 7 was made using Arc GIS 10.3. For details of the correlated studies, their salient features and other relevant information, please see Kar and Quamar (2019, 2020)

Jammu and Kashmir; partially correlated with the last phase of Kupup Lake (KPV, ~2000 yr BP to Present), Sikkim Himalaya (Sharma and Chauhan, 2001); the basin of Pindari Glacier (PD-V, ~300 yr BP onwards), Bageshwar District of Uttarakhand, Central Himalaya (Bali et al., 2015); Chandra valley (CP-VI, ~1158-647 cal yr BP), Lahaul, NW Himalaya (Rawat et al., 2015); Triloknath palaeolake (TP-IV, ~962-300 cal yr BP), Himachal Pradesh (Bali et al., 2017), India. Kar et al. (2002), however, inferred a warm and moist climate after ~850 yr BP from the outwash plain of Gangotri Glacier at Bhujbas, Greater Himalaya (Figs 6 and 7). The pace of agricultural practice and other human activities showed declining trends during the time period, as Cerealia and other cultural pollen taxa showed reduced values.

This phase of warm and humid climate with increased monsoon precipitation coincides, to some extent, with the Medieval Climatic Anomaly (MCA), that is globally known, between AD 950 and 1300 (Lamb, 1997; Mann et al., 2009; Anderson et al., 2012) (Figs 6 and 7). The MCA was also reported from Gangotri Glacier, Greater Himalaya (Kar et al., 2002), Chandra Valley, Lahaul, NW Himalaya (Rawat et al., 2015) and Triloknath Glacier, Lahaul Valley (Bali et al., 2017).

The spatial-temporal variability in monsoon intensities could be the result of the solar insolation and migration of the Inter Tropical Convergence Zone (ITCZ), North Atlantic Oscillation (NAO), and El-Niño and Southern Oscillation (ENSO) (Fleitmann et al., 2003; Gupta et al., 2003; Dutt et al., 2015).

# A NOTE ON THE ABUNDANCE OF EXTRA-LOCAL (HIGH-ALTITUDE) POLLEN

The encounter of taxa from high-altitude temperate and alpine regions (Table 2), such as *Cedrus* sp., *Abies* sp., *Picea* sp. and *Larix* sp. (coniferous tree taxa) as well as *Alnus* sp., *Betula* sp., *Carpinus* sp., *Corylus* sp., *Ilex* sp., *Salix* sp., *Aesculus* sp., *Celtis* sp. and *Skimmia* sp. (broad-leaved tree taxa), as well as *Ephedra* sp., *Rhododendron* sp. and *Dodonea* sp. (shrubby taxa) from the study area indicate long distance transport of their pollen. It could also be possible that these elements grew at lower altitudes than at present which facilitated their good representation of the above said taxa around the sampling site and probably the treeline shifted towards higher elevation due to change in climate.

Moreover, an increased precipitation in the higher elevation could potentially lead to changes in the lowland lake sediment deposits having above-mentioned highland taxa.

#### CONCLUSIONS

The present study provides a pollen-based record from a lacustrine sedimentary archive of the variability in the ISM precipitation during the Late Holocene from the Jammu region of Siwaliks/Lesser Himalaya, Western Himalaya, India. The records indicate four phases of the variations in ISM precipitation, i) increased monsoon precipitation from ~3205 to 2485 cal yr BP, ii) decreased monsoon precipitation from ~2485 to 1585 cal yr BP, iii) further decrease in monsoon precipitation from ~1585 to 865 cal yr BP, correlating with the Dark Ages Cold Period (DACP: AD 400-765; 1185 and 1550 cal yr BP) and iv) increase in monsoon precipitation from ~865 cal yr BP to Present (AD 1085 onwards), corresponding, to a certain extent, with the Medieval Climate Anomaly (MCA: AD 950–1300). The lake with a swampy margin existed in the region during the first and the last phases, however, decreased and became shallower and smaller in dimension in the two successive drier phases due to decrease in monsoon precipitation. The area was under the inception of cereal-based agricultural practices, which increased a bit during the second phase. Local and regional correlations could provide further insights into the effect of the ISM precipitation over a wide range of the Indian subcontinent.

#### ACKNOWLEDGEMENTS

I am thankful to the Director, Birbal Sahni, Institute of Palaeosciences, Lucknow, India for providing the infrastructure facilities needed to complete this research work and also for permission to publish; to the Department of Science and Technology (DST), Ministry of Science and Technology, Government of India, New Delhi, India for financial assistance in the form of DST Fast Track Young Scientist Project (SR/FTP/ ES-81/2013, dated 20/01/2014) to conduct the study. Thanks are also due to Mr. Deepak Khanna, Principal Chief Conservator of Forest (PCCF) Wildlife (WL), Jammu and Kashmir (J&K), India and to Dr. Samina Amin Charu, Research Officer of the same department for his kind permission to conduct the field work in February 2015 and also for discussion, respectively. I also thank the two anonymous reviewers for providing their encouraging, although, critical comments and detailed authoritative suggestions twice, which have substantially improved the earlier version of the manuscript. Thank you for your kindness and courtesy, but it is not customary in our journal to include editorial members in the acknowledgments.

## REFERENCES

- Anderson, D.M., Jonathan, T.O., Gupta, A.K., 2012. Increase in the Asian Monsoon during the past four centuries. Science 297, 596–599. https://doi. org/10.1126/science.1072881
- Bali, R., Ali, S.N., Bera, S.K., Patil, S.K., Agarwal, K.K., Nautiyal, C.M., 2015. Impact of Anthropocene visá-vis Holocene climatic changes on central Indian Himalayan Glaciers. In: Lollin, G. et al. (eds), Engineering Geology for Society and Territory. Volume 1, 467–471. https://doi.org/10.1007/978-3-319-09300-0\_89
- Bali, R., Chauhan, M.S., Mishra, A.K., Ali, S.N., Tomar, A., Khan, I., Singh, D.S., Srivastava P., 2017. Vegetation and climate change in temperatesubalpine belt of Himachal Pradesh since 6300 cal yrs BP, inferred frompollen evidence of Triloknath palaeolake. Quaternary International. https://doi. org/10.1016/j.quaint.2016.07.057
- Benn, D.I., Owen, L.A., 1998. The role of the Indian summer monsoon and themid-latitude westerlies in Himalayan glaciation: review and speculative discussion. Journal of Geological Society of India 15(2), 353–363. http://dx.doi.org/10.1144/gsjgs.155.2.0353
- Bhushan, R, Sati, S.P., Rana, N., Shukla, A.D., Mazumdar, A.S., Juyal, N., 2018. High-resolution milleniial and centennial scale Holocene monsoon variability in the Hugher Central Himalaya. Palaeogeography, Palaeoclimatology, Palaeoecology 489, 95–104. https://doi.org/10.1016/j.palaeo.2017.09.032
- Bonnefille, R., Anupama, K., Barboni, D., Pascal, J., Prasad, S., Sutra, J.P., 1999. Modern pollen spectra from tropical South India and Sri Lanka: altitudinal distribution. Journal of Biogeography 26, 1255–1280. https://doi.org/10.1046/j.1365-2699.1999.00359.x
- Cai, Y., Tan, L., Cheng, H., An, Z., Edward, R.L., Kelly, Megan, J., Kong, X., Wang, X., 2010. The variation of summer monsoon precipitation in central China since the last deglaciation. Earth and Planetary Science Letters 291, 21–31. https://doi. org/10.1016/j.epsl.2009.12.039
- Chakrapani, G.J., 2005. Factors controlling variations in river sediment loads. Current Science 88(4), 569–575.
- Chauhan, M.S., Sharma, C., 1996. Late Holocene vegetation of Darjeeling (Jore-Pokhari), eastern Himalaya. Palaeobotanist 45, 125–129.

- Chauhan, M.S., Sharma, C., 2000. Late Holocene vegetation and climate in Dewar Tal area, Inner Lesser Garhwal Himalaya. Palaeobotanist 49(3), 509–514.
- Chauhan, M.S., Sharma, C., Rajagopalan, G., 1997. Vegetation and climate during Late Holocene in Garhwal Himalaya. Palaeobotanist 46(1), 211–216.
- Chauhan, M.S., Mazari, R.K., Rajagopalan, G., 2000. Vegetation and climate in upper Spiti region, Himachal Pradesh during late Holocene. Current Science 79(3), 373–377.
- Chen, F.H., Huang, X.Z., Zhang, J.W., Holmes, J.A., Chen, J.H., 2006. Humid little ice age in arid central Asia documented by Bosten Lake, Xinjiang, China. Science in China Series D: Earth Sciences 49(12), 1280–1290. https://doi.org/10.1007/s11430-006-2027-4
- Colin, C., Kissel, C., Blamart, D., Turpin, L., 1998. Magnetic properties of sediments in the Bay of Bengal and the Andaman Sea: impact of rapid North Atlantic Ocean climatic events on the strength of the Indian monsoon. Earth and Planetary Science Letters 160, 623-635. https://doi.org/10.1016/ S0012-821X(98)00116-2
- Dash, S.K., 2007. Climate change: Indian perspective. Foundation Books, New Delhi, India.
- Dutt, S., Gupta, A.K., Clemen, S.C., Cheng, H., Singh, R.K., Kathayat, G., Edwards, R.L., 2015. Abrupt changes in Indian summer monsoon strength during 33,800 to 5500 years BP. Geophysical Research Letters 42(13), 5526–5532. https://doi. org/10.1002/2015GL064015
- Erdtman, G., 1943. An Introduction to Pollen Analysis. Waltham Mass., USA, pp. 1–239.
- Faegri, K., Iversen, J., 1964. Text book of pollen analysis. Waltham Mass, USA: Chronica Botanica Co; pp. 1–239.
- Fleitmann, D., Burns, S.J., Mudelsee, M., Neff, U., Kramers, J., Manginiand, A., Matter, A., 2003. Holocene forcing of the Indian monsoon recorded in a stalagmite from southern Oman. Science 300, 1737–1739. https://doi.org/10.1126/science.1083130
- Gadgill, S., 2003. The Indian monsoon and its variability. American Review of Earth and Planetary Sciences 31, 429–467.
- Ganjoo, R.K., Kumar, V., 2012. Late Quaternary fine silt deposits of Jammu, NW Himalaya: Genesis and climatic significance. Journal of Earth System Sciences 121(1), 165–182. https://doi.org/10.1007/ s12040-011-0134-x
- Gasse, F., Arnold, M., Frontes, J.C., Fort, M., Gibert, E., Huc, A., Li, B., Li, Y., Liu, Q., Melieres, F., Van Campo, E., Wang, F., Zhang, Q., 1991. A 13,000year climate record from western Tibet. Nature 353, 742–745. https://doi.org/10.1038/353742a0
- Gaussen, H., Legris, P., Viart, M., Meher-Homji, V.M., 1965. Godavari and Mahanadi Maps and Booklets. IFP.
- Grimm, E.C., 1987. CONISS: A FORTRAN 77 program for stratigraphically constrained cluster analysis by the method of incremental sum of squares.

Computers and Geosciences 13, 13-35. https://doi. org/10.1016/0098-3004(87)90022-7

- Grimm, E.C., 1991. TILIA and TILIA.GRAPH, PC spreadsheet and graphics software for pollen data. INQUA, Working Group on Data-handling Methods Newsletter 4, 5–7.
- Gunnell, Y., 1997. Relief and climate in South Asia: the influence of the Western Ghats on the current climate pattern of Peninsular India. International Journal of Climatology 17, 1169–1182. https://doi.org/10.1002/ (SICI)1097-0088(199709)17:11%3C1169::AID-JOC189%3E3.0.CO;2-W
- Gupta, A., 2002. Palaeovegetation and past climate of Late Holocene from temperate zone of Naini Tal District, Kumaun Himalaya. Acta Palaeontologica Sinica 41(4), 517–523.
- Gupta, A.K., Anderson, D.M., Overpeck, J.T., 2003. Abrupt changes in the Asian southwest monsoon during the Holocene and their links to the north Atlantic Ocean. Nature 421, 354–357. https://doi. org/10.1038/nature01340
- Gupta, H.P., Sharma, C., 1987. Pollen Flora of North-West Himalaya. Indian Association of Palynostratigraphers. Lucknow. India, pp. 1–181.
- Halley, E., 1686. On the height of the mercury in the barometer at different elevations above the surface of the earth, and on the rising and falling of the mercury on the change of weather. Philosophical Transactions, pp. 104–115. https://doi.org/10.1098/ rstl.1686.0017
- Harris, I., Jones, P.D., Osborn, T.J., Lister, D.H., 2014. Updated high-resolution grids of monthly climatic observations – the CRU TS 3.10. International Journal of Climatology 34, 623–642. https://doi. org/10.1002/joc.3711
- Helama, S., Jones, P.D., Briffa, K.R., 2017. Dark Ages Cold Period: a literature review and directions for future research. The Holocene 27(10), 1600–1606. https://doi.org/10.1177/0959683617693898
- Kar, R., Quamar, M.F., 2019. Pollen-based Quaternary palaeoclimatic studies in India: an overview of the recent advances. Palynology 43(1), 76–93. https:// doi.org/10.1080/01916122.2017.1410502
- Kar R., Quamar, M.F., 2020. Late Pleistocene-Holocene vegetation and climate change from the Western and Eastern Himalaya (India): palynological perspective. Current Science 119(2), 195–218.
- Kar, R., Ranhotra, P.S., Bhattacharayya, A., Sekar, B., 2002. Vegetation vis-à-vis climate and glacial fluctuations of the Gangotri glacier since last 2000 years. Current Science 82, 347–351.
- Köppen, W., 1918. Klassifikation der Klimate nach Temperatur, Niederschlag und Jahreslauf. Petermanns Geographische Mitteilungen 64, 193–203, 243–248.
- Lamb, H.H., 1997. Climate: Present, Past and Future. Methuen, London.
- Mann, M.E., et al., 2009. Global signatures and dynamical origins of the Little Ice Age and Medieval

Climate Anomaly. Science 326, 1256–1260. https:// doi.org/10.1126/science.1177303

- McGregor, G.R., Nieuwolt, S., 1998. Tropical Climatology. John Wiley and Sons, Chichester, pp. 339.
- Mir, A.M., 2003. Geography of Jammu-A Regional Analysis. Dilpreet Publishing House, New Delhi.
- Naidu, P.D., Ganeshram, R., Bollasina, M.A., Panmei, C., Nurnberg, D., Donges, J.F., 2020. Coherent response of the Indian monsoonal rainfall to Atlantic multi-decadal variability over the last 2000 years. Scientific Reports 10(1), 1302. https:// doi.org/10.1038/s41598-020-58265-3
- Nair, P.K.K., 1965. Pollen Grains of Western Himalayan Plants. Asia Publishing House, Bombay, India.
- Nayar, T.S., 1990. Pollen Flora of Maharashtra State, India. Today & Tomorrow's Printers & Publishers, New Delhi, India.
- Phadtare, N.R., 2000. Sharp decrease in summer monsoon strength 4000–3500 cal yr BP in the Central Higher Himalaya of India based on pollen evidence from alpine peat. Quaternary Research 53, 122–129. https://doi.org/10.1006/qres.1999.2108
- Quamar, M.F., 2019. Vegetation dynamics in response to climate change from the wetlands of Western Himalaya, India: Holocene Indian Summer Monsoon variability. The Holocene 29(2), 345–362. https://doi.org/10.1177/0959683618810401
- Quamar, M.F., 2021. Holocene vegetation and climate change from central India: An updated and a detailed pollen-based review. In: Kumaran, K.P.N., Padmalal, D. (eds), Holocene Climate Change and Environment. London: Elsevier, pp. 129–162.
- Quamar, M.F., 2022. Monsoonal climatic reconstruction from Central India during the last ca. 3600 cal yr: signatures of global climatic events, based on lacustrine sediment pollen records. Palynology 46(1), 1-18. https://doi.org/10.1080/01916122.2021 .1930605
- Quamar, M.F., Bera, S.K., 2020. Pollen records of vegetation dynamics, climate change and ISM variability since the LGM from Chhattisgarh State, central India. Review of Palaeobotany and Palynology 278, 104159. https://doi.org/10.1016/j. revpalbo.2020.104237
- Quamar, M.F., Bera, S.K., 2021. A 8400-year pollen record of vegetation dynamics and Indian Summer Monsoon climate from central Indian Core Monsoon Zone: signatures of global climatic events. Journal of the Palaeontological Society of India 66(1), 12–22.
- Quamar, M.F., Kar, R., 2020. Prolonged warming over the last ca. 11,700 cal years from the central Indian Core Monsoon Zone: pollen evidence and a synoptic overview. Review of Palaeobotany and Palynology 276, 104159. https://doi.org/10.1016/j. revpalbo.2020.104159.
- Quamar, M.F., Srivastava, J., 2013. Modern pollen rain in relation to vegetation in Jammu, Jammu and Kashmir, India. Journal of Palynology 49, 19–30.
- Quamar, M.F., Ali, S.N., Nautiyal, C.M., Bera, S.K., 2017. Vegetation and climate reconstruction based

on a ~4 ka pollen record from north Chhattisgarh, central India. Palynology, 41(4), 504–515. https://doi.org/10.1080/01916122.2017.1279236

- Quamar, M.F., Kar, R., Thakur, B., 2021. Vegetation response to the Indian Summer Monsoon (ISM) rainfall variability during the Late Holocene from the central Indian Core Monsoon Zone. The Holocene 31(7), 1197-1211. https://doi. org/10.1177/09596836211003191
- Rawat, S., Gupta, A.K., Sangode, S.J., Srivastava, P., Nainwal, H.C., 2015. Late Pleistocene–Holocene vegetation and Indian summer monsoon record from the Lahaul, Northwest Himalaya, India. Quaternary Science Reviews 114, 167–181. https://doi. org/10.1016/j.quascirev.2015.01.032
- Sharma, B.M., Kachroo, P., 1981. Flora of Jammu & Plants of Neighbourhood. Bishen Singh Mahendra Pal Singh, 23-A-Connaught Place, Dehra Dun, India.
- Sharma, C., Chauhan, M.S., 2001. Late Holocene vegetation and climate of Kupup (Sikkim), Eastern Himalaya, India. Journal of The Palaeontological Society of India 46, 51–58.
- Singh, N.P., Singh, D.K., Uniyal, B.P., 2002. Flora of Jammu and Kashmir. Vol 1. Pteridophytes, Gymnosperms and Angiosperms (Ranunculaceae-Moringaceae). Calcutta. Botanical Survey of India. pp. 900.
- Singh, S., Gupta, A., Dutt, S., Bhaumik, A.K., Anderson, D.M., 2020. Abrupt shifts in the Indian summer monsoon during the last three millennia. Quaternary International 558, 59–65. https://doi. org/10.1016/j.quaint.2020.08.033
- Singhvi, A.K., Bhattacharyya, A., Kale, V.S., Quadir, D.A., Gupta, A.K., Phadtare, N.R., Shrestha, A.B., Chauahan, O.S., Kolli, R.K., Sheikh, M.M., Manzoor, N., Adnan, M., Ashraf, J., Khan, A.M., Chauhan, M.S., Thamban, M., Yadav, R.R., Chakraborty, S., Roy, P.D., Devkota, L.P., 2010. Instrumental, terrestrial and marine records of the climate of south Asia during the Holocene: Present status, unresolved problems and societal aspects. Global Environmental Changes in South Asia, 54–124. Springer, The Netherlands. https:// doi.org/10.1007/978-1-4020-9913-7\_3
- Sun, X.J., Wu, Y.S., 1987. Distribution and quantity of sporopollen and algae in surface sediments of the Dianchi Lake, Yunnan province. Marine Geology & Quaternary Geology 7(4), 81–92 (in Chinese with English abstract).
- Trivedi, A., Chauhan, M.S., 2008. Pollen proxy records of Holocene vegetation and climate change from Mansar Lake, Jammu region, India. Current Science 95(9), 1347–1354.
- Trivedi, A., Chauhan, M.S., 2009. Holocene Vegetation and Climate Fluctuations in Northwest Himalaya, Based on Pollen Evidence from Surinsar Lake, Jammu Region, India. Journal of the Geological Society of India 74, 402–412. https://doi. org/10.1007/s12594-009-0142-5
- Wang, B., 2006. The Asian Monsoon. Springer, Chichester.